
# Timber Harvest Plan Review Workshop



## California Geological Survey

December 2008 - January 2009

### **Outline**

- I. Legal Requirements for Geologic Input
- II. Common Geologic Issues affecting THP's
- III. THP Preparation Office Research and Field Work
- IV. Determining when a Geologist is Needed
- V. Element of the Geologic Assessment
- VI. Standards of Practice

# I. Legal Requirements for Geologic Input

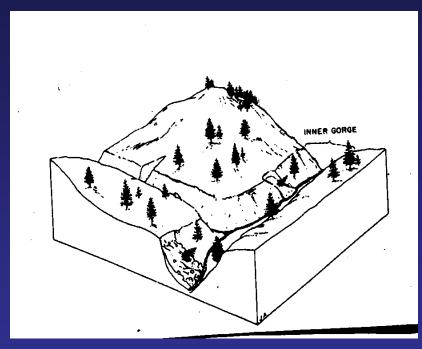
a) Forest Practice Rules

a) Geologist and Geophysical Act

## a). Forest Practice Rules Threatened and Impaired Watersheds

- Consultation with Experts (page 33)
  - Landslide identification, Soils/Erosion, Public Safety/Welfare
- Records Examined (page 33)
  - Geologic maps, previous geologic reports
- Inner Gorge (page 74)
- Surface Mining and Reclamation Act (SMARA) (page 294)
- Headwall Swales (page 304)
  - Road repair/construction/decommissioning

## Inner Gorge



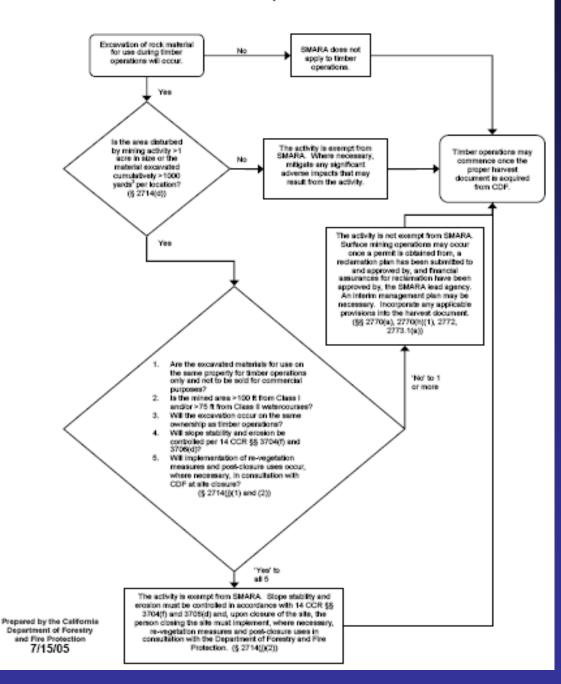


Inner Gorge is a geomorphic feature formed by coalescing scars originating from landsliding and erosional processes caused by active stream erosion. The feature is identified as that area beginning immediately adjacent to the stream channel below the first break in slope.



## **SMARA – Surface Mine and Reclamation Act** •Disturbed area exceeds 1 acre or volume is greater than 1000 cubic yards Within 100 feet of Class I Within 75 feet of Class II Within 25 feet of Class III 11/18/2008

#### How SMARA Applies to Timber Operations



#### **SMARA**


#### **DECISION**

TREE


## HEADWALL SWALES



#### FOREST PRACTICE RULES DEFENITION (2008)




Connected Headwall Swale means a geomorphic feature consisting of a concave depression, with convergent slopes typically of 65 percent or greater, that is connected to a watercourse or lake by way of a continuous linear depression. A linear depression interrupted by a landslide deposit is considered to be continuous.




# DEBRIS FLOW/TORRENT (From DMG, 1997)

### Debris Flows









#### b). Geologist and Geophysical Act

Defines who can practice geology

 Reason for Geologist and Geophysical Act is to ensure reports on which the public may rely

 Define an ethical standard of practice and competency

### II. Common Geologic Issues Affecting Timber Harvest Plans

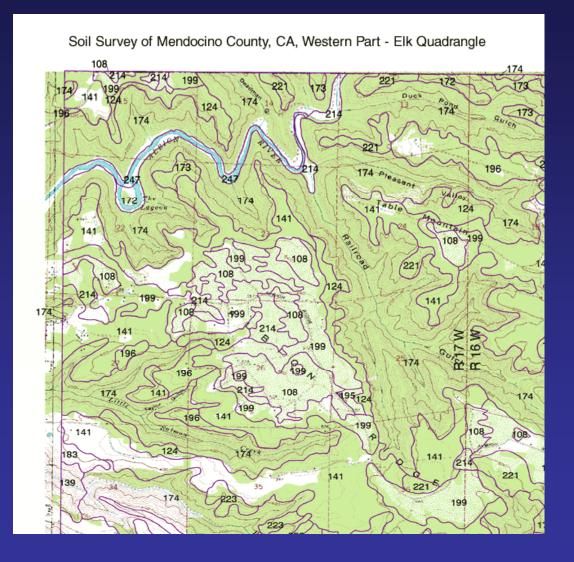
- Effects of Tree Removal on Hillslope Stability
- Effects of Road/Skid Trail Construction on Hillslope Stability and Erosion
- Excessive Sedimentation
- Impacts to:
  - Public Safety
  - Natural Resources including water quality/habitat.
  - Economic Concerns
- HCP, SYP, or other requirements

## III. Geologic Disclosure in THP RPF Office Research

- CEQA
- Regional Geologic Maps (starting point)
- Soils Maps
- Previous geologic report or reviews in the THP area.
- Aerial photo collections

## REGIONAL GEOLOGIC MAPS






SOIL

**SURVEY** 

**MAPS** 



#### RESEARCH

**PREVIOUS** 

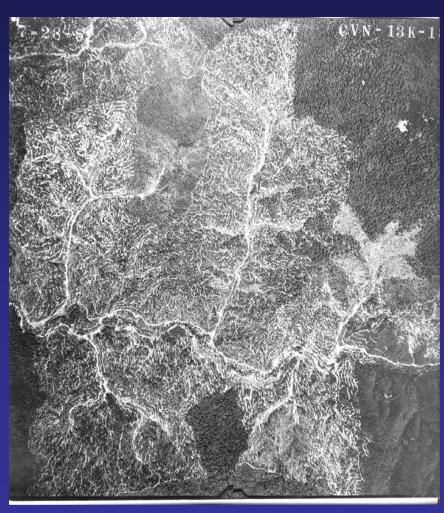
**GEOLOGIC** 

**REPORTS** 

OR

**REVIEWS** 

# AERIAL PHOTO REVIEW = HISTORY OF LAND USE





952 1"= 2000' 2000 1"= 2640

# III. Geologic Disclosure in THP RPF field work


#### Recognition of unstable areas

- CFLA guidelines
- CDMG Note 50
- CGS pre-permit consultation

#### Public Safety

- Residential structures
- Roads, Highways, Railroads
- Domestic and Municipal Water supplies
- Power lines, off site properties

## Landslide Identification





CALIFORNIA BEPARTMENT OF CONNERVATION DIVISION OF MINES AND GEOLOGY

FACTORS AFFECTING LANDSLIDES IN FORESTED TERRAIN NOTE

Landsildes and geometriphic features related to Landsides and geomatrible features related to leadest-leave been mapped by the Department of Conservation. Deviation of Mines, and Grokings (DMG) on froces lands Deviation of Mines and Grokings (DMG) oncreased under Contract with the Department of Landside terror Protection (CDF) are DMG Now-60) transition to Protection (CDF) are DMG Now-60) in this document, was developed in requirement, and is sometiment, was developed in requirement, and is soil California Department of World Resources (DWG) suitablings on free Monda, Deckman presented here are excepted (som Dediciosan (1983)).

Factors affecting landslide potential are described Factors affecting landside potential are described according to the geological conditions, dramage department, making resultent and configuration, for many experiences and configuration, conditions give greated and configuration, conditions and proposed of the configuration of the Peactice Rules (California Administrative Code, 1907), and mitigative measures recommended in numerous feedings expens represent for CDF, DWP, and the USFPS, and provide recommendations for fused measures related and provide recommendations for fused measures related And provide recommendations for forest practices related and provide recommendations for intest practices in to road construction, logging, and site preparation

#### LANDSLIDE TERMINOLOGY

Landslide terminology described here includes Laufelide ferminelings described here includes translational/mattonel slide, cartifilities debris slide, delets flowtoment times, debris slide amphiliesaeristops, and some gorge. The time slide amphiliesaeristops, in mar gorge. The time slide slide amphiliesaeristops, in mar for the slide slide slide slide amphiliesaeristops, largued, in part, as a new flower slide successes. Although flow yang be subject to continue debris delet artifles, from the slide slide slide slide slide slide landslides, in addition, many landslides are, in profily. activity these features should not authorize date and the features should not all additions in addition, many lendshifts act, in redifficient and probability act, in redifficient and the feature that one type of implications process. Accordingly the transposement of such actual process. Accordingly the transposement of such actual process. Accordingly the management of such actual process and the such actual process.

Most landslides are classified as active or doctram. The

Most fandations are classified as active or dominant. The active probably active studes are those which are presently expressed of the receipt moved, as industrial such as distinction of distinction programs and industrial such as students and plantate capps, active stude feed such as students expressed, and report special probability of the property of the such special property of the property of the such special special programs and programs and been modified by weathering and emotion and vegetation been modified by weathering and emotion and vegetation Revised 5/97

erally is well established. Although some large-scale generally is neal established. Although some large-scale land-sidings may have developed under conditions different from tody, the causes of failure may remain and movement could be renewed. Translational/Rutational Sticle

50

Definition. The translational/mustional slide is Opinition. The translational/votational side is classificated by a somewhat colleague alide instance and of these plane that is extinctly deep whose after most and of the plane that is extinctly deep whose congrared to the day of adorts about a first and a second at a constant of the second at a constant of t




Signet [. Disgrammatic desired of a translational translation from Virtual (1978).


monified from Simon (1973). Althouse, and Thomas Spaties, monified from Simon (1973). Thomas Spaties, Fourtry alleving lendstide priorities, from Simon (1973), and the spatiest pocus in Paradice and Mick Spatiest, but proposed sold and rick The State and the State of the State

8.5.52
Se Opening of Continuous, Division of Manus and Goodago, 1937. Reproduction of this TAMO You for Consumous of Public Advantage April Technology, Programmer of Continuous of April Technology, Programmer of April Technology, THE RESOURCES AGENCY

STATE OF CALIFORNIA PETE WILSON GOVERNOR

DEPARTMENT OF CONSERVATION
(AWRENCE J. GOLDZBAND)
DIRECTOR






**SCARPS** 

AND

**BENCHES** 



#### **LEANING**

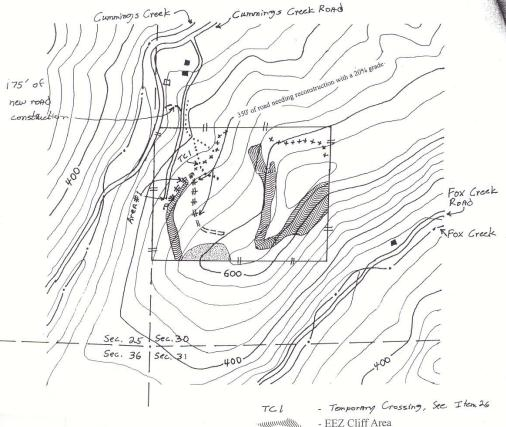
**TREES** 



ROAD
OR
LANDING
FILL
FAILURE

## IV. Determining when a geologic consultant is needed.

- CLFA Guidelines
- Impacts to Public Safety/Welfare
- Focused needs (watercourse crossings, road construction, road abandonment/decommissioning, mitigations)
- Interagency requests (new rules, HCP, TMDL, Waivers)



#### THP Map

- Plan Boundary --

====

# # # #

- Existing Permanent Road
- Existing Seasonal Road
- Seasonal Road Needing Reconstruction
- Class I Watercourse
- Class III Watercourse
  - Class IV Pond

- Clearcut Area, Rest of plan is Group Selection
- 麗 口
- House or Outbuilding
- Area of Road Reconstruction, See Section II, Item 25 Area #1
- Existing Skidtrail +++++

Hydesville & Owl Creek Quads. Cont. Int. - 40'

Scale: 1" = 500'

T. 2 N. R. 2 E. HB&M

## **PUBLIC** SAFETY

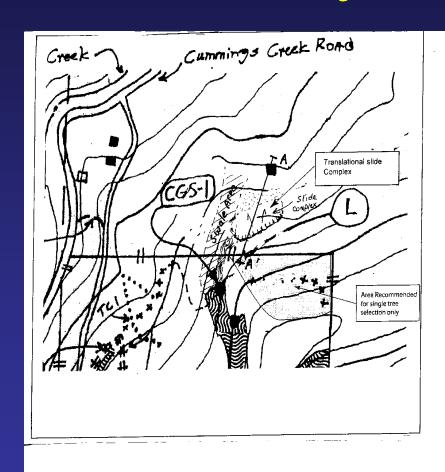


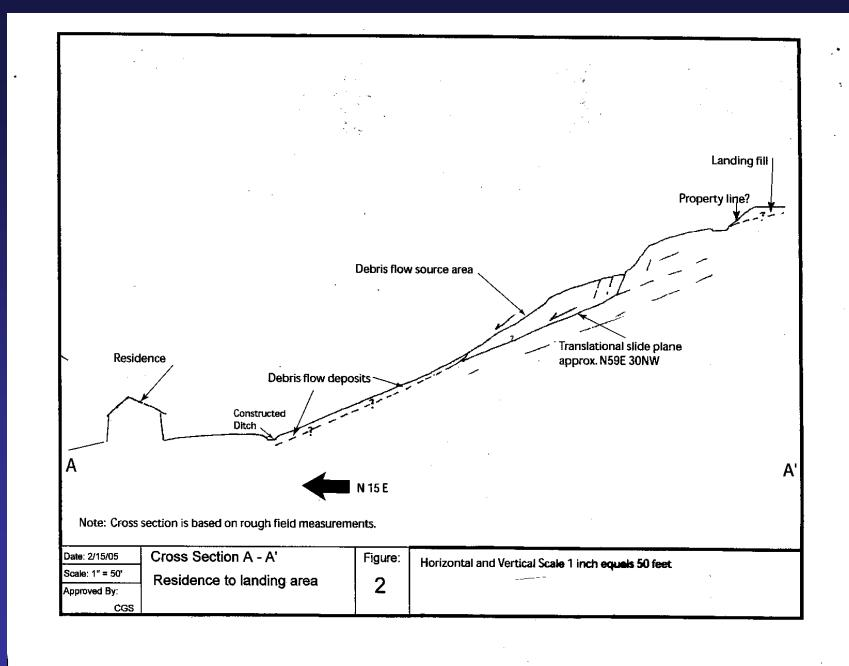
## CASE STUDY

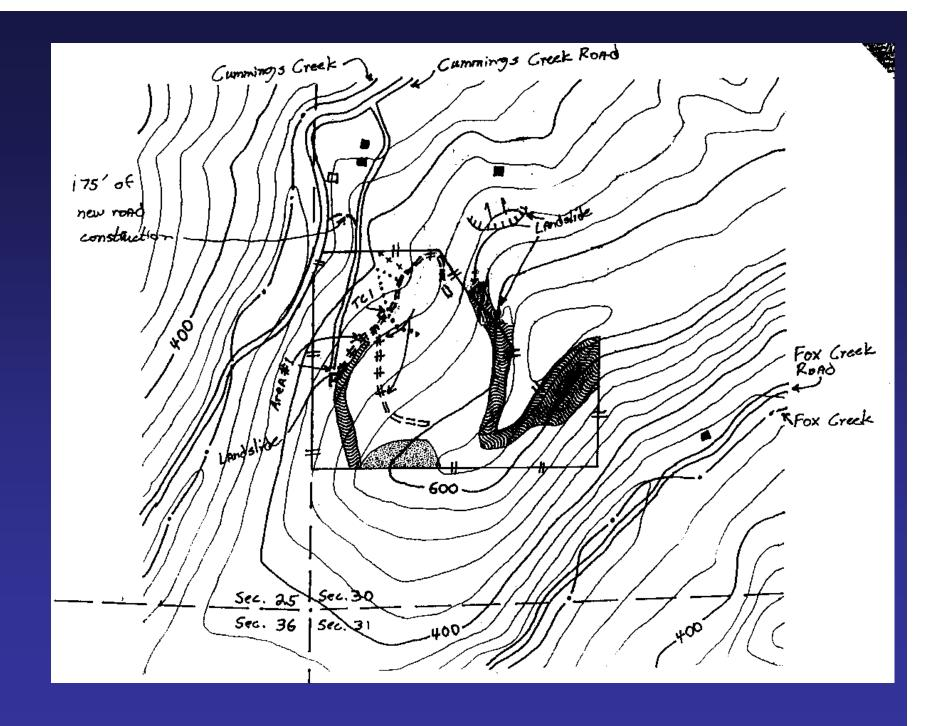
#### Original map submitted with THP

# Cummings Creek MOHO 95 Creek . 350' of road needing reconstruction.

#### CGS Review Notes Following PHI







#### V. Consultant Geologic Assessment

- Types of Investigations
  - Focused Investigation
  - Full Investigation
  - Disclosure
- What CGS expects to see
- Note 45 Guidelines for Engineering Geologic Reports for Timber Harvest Plans
- What CGS does not expect to see

#### VI. STANDARDS OF PRACTICE



CALIFORNIA DEPARTMENT OF CONSERVATION DIVISION OF MINES AND GEOLOGY

NOTE 45

#### GUIDELINES FOR ENGINEERING GEOLOGIC REPORTS FOR TIMBER HARVESTING PLANS

The following guidelines were prepared by the California Department of Conservation, Division of Mines and Geology in cooperation with the California Department of Forestry and Fire Protection, State Mining and Geology Board, State Board of Registration for Geologists and Geophysicists, and the State Board of Forestry. Note 45 was developed with input from representatives from over 30 governmental and professional organizations, universities, industry consultants and the environmental community. Significant comments were made by the Association of Engineering Geologists, North Coast Regional Water Quality Control Board, National Marine Fisheries Service, Redwood National Park, and the U.S. Forest Service. The guidelines may be used by California Registered Geologists, Certified Engineering Geologists, California Registered Civil Engineers, or Geotechnical Engineers when preparing engineering geological reports for Timber Harvesting Plans (THPs) on private, State, and Local Agency timberlands.

Timber harvesting and its associated activities can affect the public health and safety, listed species and their habitats, water quality, or public lands by activating landslides or increasing surface soil erosion. The purpose of these guidelines is to aid geologists and engineers in identifying and assessing the geologic framework of proposed timber harvesting operations to evaluate those effects.

An engineering geologic report prepared under these guidelines should assess how activities associated with timber harvesting could affect the physical environment, particularly with respect to sediment input to watercourses and lakes. The level of investigation conducted under these guidelines should be based on the potential risk to public health and safety, listed species and their habitats, water quality, or public lands. In many cases, portions of these guidelines can be modified or omitted due to the absence of given concerns or issues at the site.

The report should be written for review by agencies and the public and be prepared so that Licensed Timber Operators can understand and implement specific mitigation measures.

The report should include at a minimum, the following information:

- I. General Information
  - A. Timber Owner
  - Timberland Owner
  - Name of THP or other identifier
  - D. Location (also see section IX, b)
    - 1. 7.5' U.S. Geological Survey Topographic Quadrangle
    - 2. Legal Description
      - a. Township, Range, Section
      - b. Assessors Parcel Number (optional)
    - 3. County

(C) California Department of Conservation, Division of Mines and Geology, 1999. Reproduction of this DMG Note for classroom or public education purposes is encouraged and does not require written permission. However, please cite California Department of Conservation as source.

THE DEPARTMENT OF CONSERVATION MAKES NO WARRANTIES AS TO THE SUITABILITY OF THIS PRODUCT FOR ANY PARTICULAR PURPOSE.

A Printed with soy ink on recycled paper

THE RESOURCES AGENCY

MARY NICHOLS SECRETARY FOR RESOURCES STATE OF CALIFORNIA GRAY DAVIS

DEPARTMENT OF CONSERVATION STEVE ARTHUR ACTING DIRECTOR

#### NOTE 45

- •General **Information**
- Scope of **Investigation**
- •Geologic **Conditions**
- Proposed Activities
- Potential Effects
- Cumulative Effects
- •Mitigations
- References

